# Chapter 12: To Adapt or Not to Adapt:<sup>1</sup>

The Dilemma between Long Term Resource Management and Short Term Livelihoods

Srinivas Mudrakartha mudrakarthas@yahoo.com

#### Introduction

It has been estimated that groundwater contributes 9% to India's GDP (Vaidyanathan, 1999). Most of this contribution comes from the use of groundwater in agricultural and livestock production. Put the other way, agriculture and livestock-the two chief sources of livelihood for the masses of India, have come to depend heavily on groundwater use. While this use has brought much benefit to these sectors and the people who depend on them, the historically water focused, narrow engineering approach of the government, combined with the tendency of people to 'make the most when available, otherwise the neighbor will take it away' has led to secular decline in groundwater levels in many parts of the country (Janakarajan S, 1993, Janakarajan S, 2003). This has resulted in what may be termed as the 'tragedy of the open access'. The increasing number of dark and grey zones<sup>2</sup>, and the persisting dependence of millions of farmers on ground water indicates the chaos that will likely continue in the groundwater sector. The description of ground water governance in India as a "colossal anarchy" seems apt (Mukherji A. and Tushaar Shah 2003).

The groundwater problem in India is particularly acute in arid and semi-arid areas. Here, private investment has largely driven the groundwater boom. Farmers now chase the water table by digging and drilling deeper and investing in higher capacity pump sets. These actions have far reaching impacts and that go beyond the simple economics of groundwater abstraction.

There is already a serious shortage of irrigation water, whether sourced from surface water or ground water. In many areas, the situation has become so precarious that any shortfall in rainfall even in one season immediately generates a "drought condition" affecting the lives of people in many ways. The falling groundwater levels also have resulted in drinking water scarcity, in particular where the centralized piped water supply schemes<sup>3</sup> source from ground water (Mudrakartha *et al* 2004b). Farmers are compelled to respond and adapt to these changes in a variety of ways to keep the hearth burning, even at the cost of disruption of their social and family life. At the extreme in terms of resource management, farmers sell their topsoil to brick kilns to abet other forms of land degradation (Mudrakartha S. *et al* 2004c, Moench *et al* 2004). This indicates the desperation of some farmers who are not able to adapt.

1

<sup>&</sup>lt;sup>1</sup> ©CAB International 2007. *The Agricutural Groundwater Revolution: Opportunities and Threats to Development* (M. Glordano and K.G. Villholth). Comprehensive Assessment of Water Management in Agriculture Series.

 $<sup>^2</sup>$  Used in India to denote problem zones in groundwater maps. The zones are categorised based on annual groundwater withdrawals in relation to utilizable recharge: more than 100% of withdrawal to recharge ratio is called "overexploited," 85-100% = "dark," 65-85% "grey," and less than 65% is "white."

<sup>&</sup>lt;sup>3</sup> For the past few decades, drinking and domestic water to cities and towns is supplied through pipelines sourcing from either surface water or ground water.

What we now see is a dilemma between short term livelihoods and long term resource management, between immediate gains and long term human welfare as well as resource sustainability. The tendency to obtain short term benefits even at the cost of resource degradation seems to have set in; that segment of population which depends directly on ground water for its primary livelihoods seems to be facing a constant threat to its conservation and resource management efforts.

This chapter attempts to capture the multifaceted social, physical, cultural, policy and economic dimensions of this dilemma through the study of farmer response to drought, an extreme and compressed example of the general decline in groundwater resources. The study was focused on three arid and semi-arid districts in the Indian state of Gujarat which experienced drought over the period 1999-2002.

To do this, the chapter first describes the groundwater situation and drought in western India. It then describes the differential impact of drought on agricultural production and the adaptations farmers have made to respond to new conditions. Finally, the study examines how the impact of drought varied across the three study areas, the factors behind this differentiation, and what it tells us about policy and practical options for groundwater management.

# **Drought and Groundwater Hydrologic Response**

The definition of drought varies across countries and also within different areas within a country. Half of India, at any point of time, generally suffers from some kind of drought conditions. A meteorological drought<sup>4</sup> is defined as "a sustained, regionally extensive, deficiency in precipitation condition" (Ramachandran, Frontline, 2000). The impacts of meteorological drought on water resources, agriculture, and social and economic activities give rise to what have been called hydrological<sup>5</sup> and, most important for our purposes, agricultural droughts.

Agricultural drought is something which occurs widely in India. About 68 per cent of net sown area in India is highly vulnerable to agricultural drought. Most of this area is located in the 60% of the country which is arid and semi-arid (Tenth Five Year Plan, 2002-07). When drought occurs, there is a loss of biomass along with essential soil building micro-organisms due to the denuded soils being subjected to prolonged periods of dryness. As pressure on resources grows, there is often no time for the land to recover before the land is again put to use.

As per the Indian Meteorological Department, a meteorological drought is said to occur when the deficiency of rainfall at a meteorological sub-division level is 25 per cent or more of the long-term average of that sub-division for a given period. The drought is considered "moderate", if the deficiency is between 26 and 50 per cent, and "severe" if it is more than 50 per cent.

prolonged meteorological drought causes hydrological drought in the form of scarcity of surface water and declined groundwater levels causing severe shortage of water for both human and animal needs.

<sup>&</sup>lt;sup>6</sup>Agricultural drought is said to occur when soil moisture and rainfall are inadequate during the crop growing season to support healthy crop growth to maturity. For crops, this causes extreme stress and wilting. Technically, for the purpose of assessment, agricultural drought t is defined as a period of four consecutive weeks of severe meteorological drought with a rainfall deficiency of more than 50 per cent of the Long Term Average or with a weekly rainfall of 5 cm or less during the period from mid-May to mid-October (the kharif season) when 80 per cent of the country's total crop is planted, or six such consecutive weeks during the rest of the year.

Effects of prolonged agricultural drought, in particular in western India, are manifest in the form of drastic decline in groundwater levels. Out of the 7,928 assessment units, 673 units fall under Over-exploited category and 425 units 'Dark' category. Gujarat falls in the highly over-exploited category<sup>7</sup>.

As also highlighted by Shah in chapter two of this volume, data from the Minor Irrigation Census (GoI, 1996) has shown that continuous decline of groundwater levels has resulted in a large number of wells and borewells going dry in many parts of India. In Western India, where depletion is the highest, more than 50% of the wells and borewells are out of commission.

The most recent major drought spell in India was from 1999-2002/3 with conditions in the year 2000 being most severe. In 2000, as can be seen from Table 1, almost 55,000 villages or 12% of India's total were affected. The state of our case study region, Gujarat, too suffered from drought during the same period, again with the year 2000 being the most severe. In fact, the situation was so severe that not only water for agriculture but also drinking water for cattle and even human consumption was in extremely short supply.

Sr. No	Year	Distric ts affecte d	Villages affected (No.)	Populati on affected (millions)	Damage to cropped area (million Ha)	Estimated value of damaged crops (USD in million)	Cattle population affected (in millions)
1	1999	125	NA	37.00	13.42	1.44	34.56
2	2000	110	54,883	37.81	36.70	79.12	54.17
3	2001	103	22,255	8.82	6.74	NA	3.428

Table 1: Losses due to Drought 1999-2001

*Source:* Annual Reports, Natural Disaster Management Division, Ministry of Agriculture, Government of India (in Tenth Five Year Plan, 2002-07).

# Description of the research study areas

In the context of the 1999-2002/3 drought, we conducted a study in three areas of Gujarat, India, to try and understand how people respond differentially to changing resource, in particular groundwater, conditions and what that may suggest for groundwater management paradigms. The twenty villages studied are located in the Bhuj *taluka* of the arid Kachchh district, and in the semi arid Gadhwada<sup>8</sup> region of Satlasana and Bhiloda *talukas* in Mehsana and Sabarkantha districts respectively of the Aravalli hills region which forms the uppermost catchment of the Sabarmati river basin. All the study areas are drought prone where climate is a major factor

<sup>7</sup>According to the Central Groundwater Board, Ministry of Water Resources, Government of India, the dark zones in India are growing at a rate of 5.5% per annum; if corrective measures are not taken, then by 2017-18, roughly 36% of the blocks in India would face serious problems of over exploitation of groundwater resources.

\_

<sup>&</sup>lt;sup>8</sup> Gadhwada is a cluster of 27 villages (including the study villages) in Satlasana *taluka* of Mehsana district in north Gujarat with similar socio-cultural conditions.

contributing to regular drought occurrence and desertification processes; in Kachchh, there is also a salinisation dimension. During the past fifty years, Kachchh suffered thirty years of predominantly agricultural drought, while north Gujarat suffers drought 3-5 years out of every ten-year period. The key socio-economic and physical aspects of the study sites are given in appendix 1.

The study was conducted across 400 households spread across twenty villages in the three study sites. The study was conducted over a two and half year period during 2002-04. Data from beyond the study duration was also used as these are VIKSAT<sup>9</sup>'s regular project villages. The study was carried out through structured questionnaire as well as through unstructured check lists to capture certain adaptive strategy dimensions through focus groups such as with farmers and women. Since migration formed a key adaptive strategy, families were also interacted with for understanding of stress dimensions, and the extent of their willingness and comfort.

Both north Gujarat and Kachchh are drought prone regions; but the frequency, intensity and type of drought are different and so also is the perception of the people and their adaptive mechanisms. As seen from the table, the rainfall conditions, social, caste composition, natural resource conditions, hydrogeology and livelihood composition are all different.

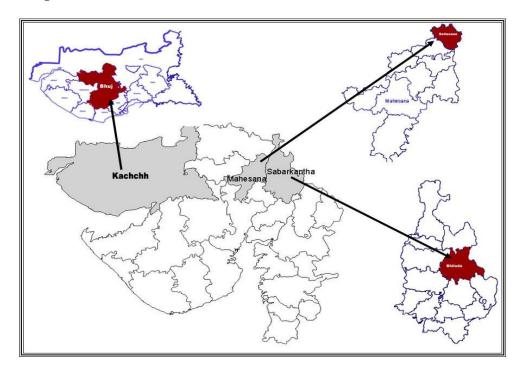


Figure 1: Map of Gujarat showing areas of research study on Adaptive Strategies

<sup>&</sup>lt;sup>9</sup> VIKSAT Nehru Foundation for Development, Thaltej Tekra, Ahmedabad-380 054 is engaged in promoting people's institutions for natural resource management and livelihoods enhancement for the past three decades through its five field offices, all located in arid and semi arid regions of Gujarat.

# Ground water decline, drought conditions and associated impacts

The study found that water level declines have been quite drastic in all the three study areas. For example, in Satlasana, the wells were dry with the shallow yielding aquifers totally dewatered. Attempts by farmers to deepen their wells, including drilling of vertical extension bores, met with limited success as the additional yield did not sustain for long. Some farmers from took risk and drilled new deep borewells. Only 5 out of 11 borewells drilled across four villages yielded reasonable quantity of water. The rest were dry. By the year 2001, most of the existing and new wells and the borewells had more or less dried up. Low rainfall did not result in much surface water flows and hence there was not much recharge to the ground\_with the result that the area cultivated and the yields suffered a drastic reduction.

Figure 2 for Nana Kothasana is a typical representation of the above scenario for the Gadhwada region while Table 2 presents data on the yield obtained based on focus group discussion in Bhanavas. The comparison was between a normal year (considered here as 1998) and the drought period 1999-2002. It is clearly seen that in Satlasana, the total annual agricultural production was reduced by a drastic 60-70% during kharif and 80-95% during rabi; for summer crops, the reduction was in the range of 90-95% between 1996-97 and 2002-03. In many cases, the summer crop was almost nil.

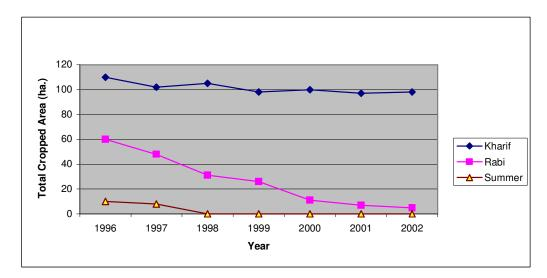


Figure 2: Trends in Cropped area in Nana Kothasana Village

Table 2: Decline in Production of Selected Crops in Bhanavas Village

V	1998	1999	2000	2001	2002			
Year	(%)	(%)	(%)	(%)	(%)			
Crop								
Monsoon crops								
Groundnut	100	50	Did not	Did not	Crop failed			
			cultivate cultivate					
Cluster beans	100	30	Did not	Did not	Crop failed			
			cultivate	cultivate				
Maize	100	50	Did not	Did not	Crop failed			
			cultivate	cultivate				
Minor millet	100	70	50	25	Crop failed			
(Bajra)								
Winter crops								
Wheat	100	50	25	10	5			
Mustard	100	50	Did not	Did not	Did not			
			cultivate	cultivate	cultivate			
Tobacco	100	10	Did not	Did not	Did not			
			cultivate	cultivate	cultivate			

Source: Mudrakartha S, et al 2004c).

Note: Year 2000 was the severest of all the four years of drought.

Similarly, the impact on livestock was also severe. Ten percent of the cattle died in Bhiloda, 17% in Bhuj and 16% in Satlasana. The arid Bhuj also witnessed the death of 21% its camels, in spite of their known resilience and adaptability to water scarcity conditions (Mudrakartha S, 2002, Mudrakartha S *et al*, 2004c).

The fall in agricultural output and loss of livestock generally had an adverse impact across all the rural families in the study areas. Rural families have a tradition of ensuring their family level food grain requirement through agriculture. Instead, people were forced to purchase their food grain requirements from the market. The much needed cash flow for this was coming from the animal husbandry which has assumed greater significance as livelihood realignment took place. Figure 4 is a typical representation of the livelihood realignment in the study villages. As can be seen from the figure, there was an overall drop in income to 33% of its pervious levels by the end of the end of the 4-year drought period. As will be explained below, however, this drop and the overall impact of drought was not uniform across study sites. Reduction of income has also led to families spending less on food. While this reduction was 70% in Satlasana and 30% in Bhiloda, Bhuj families ended up spending 9% more than usual. It is interesting to note that the availability of work and cash flow in Bhuj in the years after earthquake of 2001 helped them to spend money on food.

A few more things were happening on the agriculture front. First, due to the prolonged drought there was total erosion of the well established agro-biodiversity using local composite seeds and low chemical fertilizers; second, since farmers' cash flow was greatly eroded during or at the end of the drought period, they bought poor quality seeds pushed by money lenders who also sell agricultural inputs. Third, newer seed varieties pushed by the market replaced the conventional, pest tolerant local varieties.

# **Economic Impacts**

Figure 3 shows the economic impact of drought on the people in the three study sites. As can be seen, there is a movement of families from both higher to lower income levels and across the poverty line (BPL<sup>10</sup>) under the influence of prolonged drought conditions. In other words, people have become poorer in both relative and absolute terms. However, the impacts were not the same in each study area.

Satlasana turned out to be the most vulnerable in spite of people's generally good economic condition. From almost nil during normal years, the number of families below poverty line during drought swelled to as high as 69%! High drought proneness has made Bhuj families to evolve handicrafts and metal work which provide significant income and cash flow throughout the year, often for the international market. Although Bhiloda suffered less relatively, in terms of intensity and magnitude, it was significant. In depth discussion is available from the publication Adaptive Capacity and Livelihood Resilience by the collaborative partners, edited by Marcus Moench & Ajaya Dixit (2004).

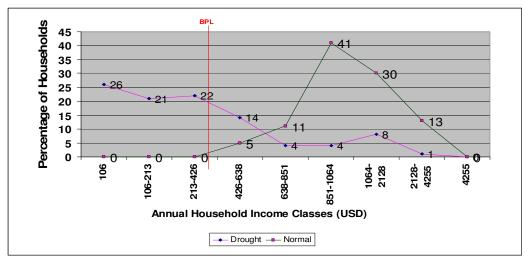


Figure 3(a): Income Distribution of Sample Households in Drought and Normal Years in Satlasana Area

\_

<sup>&</sup>lt;sup>10</sup> The BPL (below poverty line) income generally considered as per the World Bank norms is USD 1 per day or INR.17,000 per year. We have used a generous figure of INR.20,000 per annum.

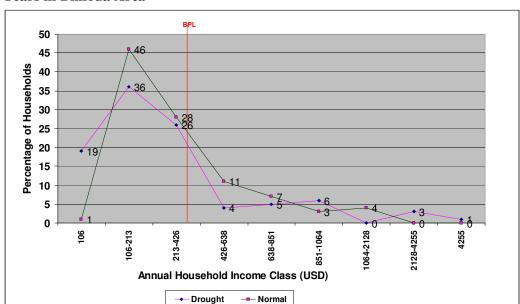
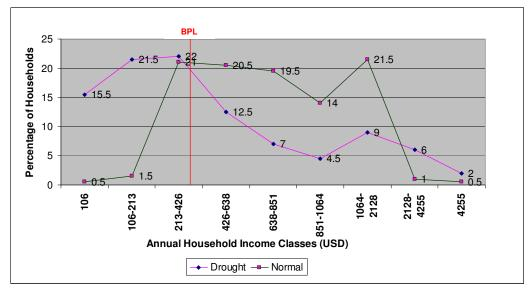


Figure 3(b): Income Distribution of Sample Households in Drought and Normal Years in Bhiloda Area

Figure 3(c): Income Distribution of Sample Households in Drought and Normal Years in Bhuj Area



# Adaptive responses

How did the people respond to the declining water levels and the drought conditions? In the first instance, those families who had savings tended to use them to cover food expenses and other basic requirements. During the initial years of drought, about 35% of the respondents in Bhiloda and 13.5% in Bhuj, though none in Satlasana, used up their past savings. Many families also resorted to borrowing money-47% in Bhiloda, 23% in Bhuj and 19% in Satlasana.

In addition to current consumption, farmers also deepened wells, drilled new borewells and invested on higher horse power pumpsets in an effort to meet with critical irrigation and livestock needs. Required money was sought to be raised, mostly from traders and moneylenders, often at very high rate of interest (36-60% per annum depending upon credibility, amount of loan, time duration and mortgagability). Interestingly, banks were not willing to finance drilling of bore wells. For example, out of the eight farmers who drilled bore wells in Bhanavas village, five borrowed from moneylenders at 3% interest per month, one sold jewellery to raise money and two others borrowed from better off farmers in a neighbouring village Mumanvas. In addition to the 3% interest per month, the money lenders also charged one-third of the crop share. A significant number of families also sold trees, livestock or other assets. People rarely sold their agriculture land due to the social status attached to it but often did mortgage it. Interestingly, in the case of land mortgage, the creditor carries out agriculture operations on the mortgaged land and does not share any returns with the land owner.

Some farmers also responded to the challenging water resource conditions by creating new institutions for access. For example, some small and marginal farmers in Satlasana pooled in their resources and went in for joint borewells in a bid to access groundwater for irrigation. This strategy to share the high cost of investment meant access to water that individually these farmers could never afford.

#### Groundwater and livelihood change

Chhatrasinh of Bhanavas, high school educated, married, father of three, has 4 acres of land in two pieces. The 3-acre piece has irrigation facility from a joint well. He followed the general cropping pattern of the area, i.e., groundnut, *gowar (cluster beans)*, *bajri (pearl millet)*, castor and maize in kharif; wheat and castor in rabi; and *bajri (pearl millet)* in summer. He dug these wells in 1980 and installed electric pump sets of 5 horsepower each in 1987. Plenty of water was available at a depth of 5-8 metres below ground level. Responding to the demand, Chhatrasinh used to sell water to 7 farmers to irrigate 10 acres of land. The payment terms varied. Some paid at the rate of ½ of the crop while others paid USD 0.25 per hour. The farmers who used to cultivate castor needed only 2 irrigations for 4 hours in a month whereas crops such as wheat needed 6-7 irrigations in a month. Hence the castor cultivators used to pay in cash and the wheat cultivators in kind. He used to earn about USD 425 per year by selling water for winter and summer crops.

Chhatrasinh sold water this way for almost 8 years till the water levels started to dip in 1995. During that year, he deepened both the wells by 8 metres each. Within five years, that is, by the year 2000, both the wells dried up again. Chhatrasinh decided to drill a new bore well. However, the first one although drilled to 80 metres struck no water. A few months later, he drilled another bore well of 100 metres depth. This well struck water at 65 metres enough to irrigate 4 acres of land. For two years, the second bore well yielded. By 2003, that is, within three years, the bore well could irrigate just 1 acre of fodder crop (*rajka bajri* (*pearl millet*)). This was a jointly owned well, shared with his cousins. Together they had borrowed USD 1065 at an interest rate of

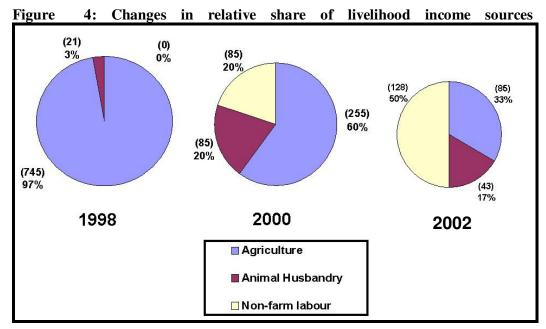
3% per month for drilling this bore well from a private source. So far they could not repay the loan.

After the depletion of groundwater and subsequent collapse of agriculture, for the past two years, Chhatrasinh and his son are working as labourers wherever work is available. During 2003, although the monsoon was good after a bad spell of four years, he had sown only *bajri* (*pearl millet*) as he did not want to take any major risks with the uncertain monsoon.

There was a drastic impact on the livelihood occupation scenario between the normal year 1998 and the drought years 1999-2002. As can be seen from the figure 4, in 1998, 97% of the people were engaged in agriculture, which reduced drastically to 33% in 2002. The displaced farmers abandoned agriculture operations temporarily and migrated to urban centres to work as construction labour, or as agriculture wage labour in better water endowed areas (Moench and Dixit, 2004, Mudrakartha S *et al* 2004c).

Animal husbandry gradually emerged as an important means of livelihood occupation during drought in Mehsana and Sabarkantha districts as it could feed easily into the existing dairy cooperatives (Figure 4). The drought compelled the people to take a relook at their animal husbandry practices. They abandoned their unproductive cattle, and took better care of the productive ones indicating a significant change in the mind set. This has allowed them to increase their net returns from animal husbandry in spite of animal deaths.

Dairies such as the Mahesana Dairy in Gujarat who have a mandate to take care of the small milk producers take up collection, storage, processing and redistribution of milk to whole of the district and beyond. It also manufactures and sells milk products throughout the year. During the drought, the dairy has come forward to supply food concentrate for cattle so as to maintain its own production schedules. Since the returns were quick, and the much needed cash was available in dairy farming, farmers ploughed back some earnings from the milk income for purchasing fodder at higher cost from elsewhere; they also sourced subsidized fodder supplied by the government as part of the drought relief programme.



Source: (Mudrakartha S, et al 2004, COMMAN 2005)

Note: Income shown in brackets is annual income of a typical family in USD.

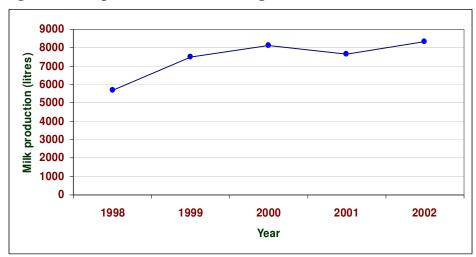


Figure 5: Milk production in Umri village, Satlasana taluka

Source: Dairy Co-operative, Umri, 2003

Migration (permanent, temporary and commuting to nearby villages and urban areas for work) emerged as another important adaptation strategy. Around 15.5%, 10.8% and 21.4% of population migrated from Bhiloda, Bhuj and Satlasana respectively. About 21% of the working population of Satlasana commuted to the nearby town for work on a daily basis. About 2.3% of children below the age of 14 from Satlasana had migrated for work. Child migration also took place either along with parents or individually which affected not only their education but also exposed them to greater health and security risks (Mudrakartha S *et al* 2004, Moench & Dixit 2004).

The study found that the overwhelming reason for migration was livelihood related employment. 100% of the migrants in Satlasana, 96% in Bhiloda and 87% in Bhuj

migrated in search of employment. In Bhuj, since livestock is a major source of livelihood, 13% of migrants migrated purely for the purpose of grazing cattle.

The caste system and infrastructure development also played an interesting role in facilitating migration. For example, people used their kinship relationship and social networks for obtaining information about the availability of wage labor (civil, construction, semi-skilled and others) and job opportunities through caste members residing in nearby well endowed villages, cities and towns. The massive expansion of road network, power projects, bridges and communications in recent decades facilitated the movement of information as well as labour force. Although migration was prompted by immediate need, in a number of cases migrants stayed on, leaving agriculture to other family members or leasing away their land.

Further, some farmers have also resorted to extreme option of selling/leasing away top soil to manage livelihood stress. This phenomenon is seen in areas with severe water scarcity and dried up aquifers such as in Satlasana.

What role does the forestry management play? The study shows that consistent, longer term investment on resource regeneration has a positive impact on the environmental flows and thereby reduces the impact of, and vulnerability to, drought. The following compares the three study sites from this angle.

Prolonged exposure to drought conditions historically has led to families in Bhuj to evolve alternative income generating occupations such as handicrafts and metal work. They have also developed reasonable links with the international market. Bhiloda villages have invested time and efforts on forest protection and regeneration in thousands of hectares under the inspiration and guidance of VIKSAT and the Bhiloda federation. Regeneration of catchment areas has helped significant surface water conservation resulting in availability of ground water throughout the year. A noteworthy difference is that while the impact of rainfall failure is felt immediately in Satlasana, it is felt with a time lag of one and a half year in Bhiloda. In other words, Satlasana was less prepared when a prolonged and intense period of drought occurred recently (1999-2002/3) and therefore had to suffer the most. As negligible forest area exists in Satlasana, people have of late focused more on the non-land based income generation activities. One of the most popular alternative options for women is with the diamond polishing industries and private business.

It may be mentioned that the forestry programme in Bhiloda has been active for the past two decades supported by an NGO<sup>11</sup> through promotion of effective, robust institutions at village<sup>12</sup> and *taluka*<sup>13</sup> levels which was expanded to the state<sup>14</sup> level. Further, not just a few villages, but most of the Bhiloda *taluka* is engaged in the ongoing successful joint forest management<sup>15</sup> program which in addition to

 $<sup>^{11}</sup>$  VIKSAT

<sup>&</sup>lt;sup>12</sup> Tree Growers Cooperative Societies, a common form of village level institutions in Gujarat registered under the Cooperative Societies Registration Act.

<sup>&</sup>lt;sup>13</sup> Bhiloda *Taluka* Lok Van Kalyan Sahkari Sangh Ltd., a *taluka* level federation of village level institutions, registered under the Cooperative Societies Registration Act.

<sup>&</sup>lt;sup>14</sup> Sanghathan Kshamata Manch-SAKSHAM; Secretariat at VIKSAT, Ahmedabad. SAKSAM is a state level federation of federations registered as a Trust and Society.

<sup>&</sup>lt;sup>15</sup> VIKSAT and one of the villages have been awarded the prestigious national award-Indira Vriksh Mitra Award in 1999 and 2005 respectively.

maintaining the environmental flows, also provided them interim forest products. These include non-timber products (amla, timru leaves, gums and resins, *safed musli* and other herbal products) and fuel wood, fodder and grasses, and small timber help them to obtain critical additional cash income. On an average, a family earns USD25 to 110 per year from any one product, in addition to fuel wood and fodder collection. Wage labour is also available in forest for plantation and other works regularly provided by the forest department (VIKSAT Annual Reports 1998-2005).

Finally, the tribal job reservation policy has ensured that there is at least one working member from every third family in Bhiloda; the policy of free education for women has encouraged more women going to schools and colleges in order to improve their chances of obtaining jobs.

# People's Perceptions and Responses to Droughts

People's response to a particular event has a strong relationship with the social, cultural, climatic, physical and psychological aspects. There has been a perceptible change noticed in the manner in which disasters, read droughts, are being viewed and managed. Prolonged and frequent innings with the droughts have compelled people to evolve adaptive and coping mechanisms in tune with the changing externalities. Drought is no more considered in its conventional sense, but means different things to different people. For instance, farmers from Western Rajasthan and Gujarat feel that drought is when their son loses job in the city (Moench and Dixit, 2004) or when they are forced to employ at least one male member outside of the family avocation. This perception also varies with caste. For Darbars (a forward caste), drought is when the woman is also forced to work as labour as has happened in the 1999-2002/3 drought spell.

The study found out that about 60% of the population in Satlasana and Bhuj areas believe that the drought is due to insufficient rain while in Bhiloda, only 28% subscribe to this view. On analysis, it is found that the risk taking ability in Satlasana and Bhuj is low, while in Bhiloda, it is high, aided by the confidence derived from healthy management of village forests that yields fuelwood, fodder and non timber forest products, some of which they sell and obtain reasonable cash flow (VIKSAT Annual Reports 1998-2005). The tribals of Bhiloda find that investment in forest management would secure their livelihoods. Further, resource exploitation and consequent livelihood erosion is not a major issue in Bhiloda due to restrictions by certain tribal related policies. For example, sale of land beyond tribal families is legally prohibited with a view to protecting their livelihoods. However, such policy may also restrict development of tribal areas, although agriculture and livestock based livelihoods are less threatened. Further, tribal job reservation policy assures government service for at least one member per family; women increasingly participate in small businesses-all of which develops a sense of confidence.

The perception of scarcity of water as a major reason for drought comes out clearly as believed by 80-90% of the respondents from Satlasana and Bhiloda and only16% from Bhuj.

On the practical front, diversification is emerging as a major strategy to reduce livelihood vulnerability. Diversification is happening on two fronts, one externally, beyond the primary vocations, agriculture and animal husbandry; two, internally, within the agriculture sector, for example, by going in for a mix of crops as in the case of Satlasana farmers.

The study also identified some extreme cases of adaptive mechanisms such as sale of assets (land and cattle) and top soil which are often difficult to earn back. People are aware that removal of top soil leads to serious micro-level ecological and soil nutritional imbalance that has not only immediate effect on yields but also livelihood implications for generations. Although faced with the immediate need of maintaining the families, farmers chose this option because they prefer selling top soil to land. This option jeopardises not only the family level food security system (for both humans and livestock) but also results in loss of contribution to the national food basket.

People have been increasingly adopting external diversification too. Possessing diverse skills is being recognized as a sure way of widening the safety net against drought. For example, in the tribal Bhiloda *taluka*, there has been a perceptible increase in the attendance of school and college going children, both boys and girls, primarily motivated by the job opportunities. Every third house has at least one person working in government service, in addition to a significant number working in private establishments and in small scale industries.

The past four years have seen women SHGs increasingly seeking loans from financial institutions such as the nationalised banks and NABARD<sup>16</sup> for various livelihood purposes which indicates the increasing role of women in livelihoods, and their concern to become "creditworthy" (Mudrakartha S, 2006). Access to funds has helped women members to really consolidate the livelihoods options, not only the primary occupations, but also the non land income generating activities. This increased basket of options is enhancing people's capabilities to face future drought events with confidence.

### **Gender Implications of drought events**

The study shows that female literacy is very low at 31% in Satlasana (a heterogeneous community), compared to the State average 38%, because of the strong perception that girls should take care of household work and siblings. Consequently, 98% of women are engaged in household work. (Mudrakartha S *et al* 2004, COMMAN 2005).

Interestingly, the Bhiloda tribal belt and Bhuj have a higher female literacy rate at 43%. The availability of service sector options in Bhiloda has encouraged enrolment of girl children in schools which is higher compared to other study areas. Further, women also take up business (22%) in Bhiloda. In contrast, in Satlasana, women do not go in for either service or business. This is because of the socio-cultural restrictions on women, in particular, of higher castes.

\_

<sup>&</sup>lt;sup>16</sup> National Bank for Agriculture and Rural Development is established as a development bank, in terms of the preamble of the act, "for providing and regulation credit and other facilities for the promotion and development of agriculture, small scale industries, cottage and village industries, handicrafts, and other rural crafts and other allied economic activities in rural areas with a view to promoting integrated rural development and securing prosperity of rural areas and for matters connected therewith or incidental thereto."".

Although Bhiloda and Bhuj show similar female literacy, the business opportunity for females is slightly more in Bhiloda. In contrast to Bhiloda, the service opportunity in Bhuj is found to be nil.

Notably, a disturbing trend is found in the sex composition across the study areas. The overall sex ratio (Bhiloda, Bhuj and Satlasana) was 920/1000 as per primary survey (Mudrakartha S et al 2004, Moench and Dixit, 2004) comparable with official record of 919/1000 (Census 2001). However, the primary survey threw up the following startling facts:

- Bhiloda: 928/1000; Bhuj: 965/1000; Satlasana: 920/1000
- Sex ratio of children up to 5 years: Bhiloda: 717/1000 (highly unfavourable to females); Bhuj: 855/1000; Satlasana: 756/1000
- In Satlasana, the sex ratio in the age group of 6-14 years is 662/1000, which is alarming (due to preference for male children, *inter alia*).

In other words, the overall sex ratio of children up to 5 years of age in the study areas is 789/1000, which is a matter of serious concern. Of much more concern are the Bhiloda and Satlasana areas where the ratio is even more skewed. This scenario projects a great gender and social disparity for the future.

Does drought has an impact on the adverse sex ratio? It was difficult to establish a direct link between the adverse sex ratio and droughts, also because this dimension was beyond the scope of the project. However, indirect evidences include, in addition to the socio-cultural beliefs and other practices, the drastic reduction in the expense on food consumption in chronically drought affected areas, which was 70% in Satlasana and 30% in Bhiloda. In contrast, the expense increased by 9% in Bhuj due to the availability of cash flow because of the large number of post-Bhuj earthquake relief and rehabilitation programmes. Such an adaptive approach has inherent sacrifice more by womenfolk who in Indian custom prefer to feed the adult male and the male children first. It was informally gathered that this often led to malnutrition and increased susceptibility to illnesses, of mother and child-all of which was beyond the scope of the research study.

Was there an effect on the marriage prospects of girl children in view of the economic and health impacts of drought? The study established a direct link in terms of rise in the marriage age of girls as prospective families avoided marrying their children in to families living in drought prone areas. Early age marriages were also reported as some poor families married off girl children unable to feed them; often, two sisters were married off at a time to save on the marriage costs. The lower dowry demand for younger girls also contributed to early marriage. Ironically, there was also a rise in the marriage age of girls as some parents delayed the marriage age of the second daughter as they needed time to gather money. This was particularly observed in families with 2-3 girls or more.

Interestingly, over the past 6-7 years, the Prajapati community of Satlasana taluka has evolved a system of "mass marriages" as a coping mechanism. This is a low cost marriage arrangement where many girls and boys are married off in a common ceremony, where there is no demand for dowry.

# **Carrying Forward Adaptive Strategies**

Post-drought spell of 1999-2002/3, specific efforts were made both by the community based institutions and the local NGO to take forward people's adaptive strategies, as described below:

- Convinced by the performance of the water harvesting structures built by VIKSAT in 2001, increasing number of village institutions are drawing government schemes for construction of check dams and farm ponds under Sardar Jal Sanchay Yojana and Sujalam Suflam schemes respectively. They now recognise that in semi arid and arid zones, enhancing water storage is imperative, and if possible, within the subsurface to avoid the high evaporation losses. For example, in Satlasana, more than 100 check dams have been constructed during the past four years. The AGRAR<sup>17</sup> study established that the tanks and check dams in that order are the most efficient structures in the given hydrogeological conditions to enhance ground water recharge and stabilise agriculture yields and would help reduce vulnerability to rainfall uncertainties (Mudrakartha S, J. Srinath *et al*, 2005). In Mehsana and Sabarkantha, water harvesting structures are still less in vogue.
- Initially supported by NABARD, women in Satlasana and Bhiloda have started forming into self help groups 3-4 years ago. Taking bigger strides, they have recently federated at the *taluka* level to carry forward the process to the large number of villages in the *talukas*. Significantly, in Satlasana, a nationalised bank was so impressed with the functioning of the SHGs that it extended loans to these villages previously considered non-creditworthy. Over the past year, these groups have taken loans to the extent of USD 90,000 with cent per cent repayment. Interestingly, some groups have also taken loans for the purpose of constructing check dams which they repaid once the instalment from the government scheme was available. This new initiative and noteworthy performance of the Satlsana groups has encouraged the bank to make the check dam construction a bankable scheme-a significant policy change.
- Looking at the Satlasana experience, the same bank (State Bank of India) has extended financial support to Bhiloda and Bhuj villages also. Thus, all the three study areas are now having access to funds on repayment basis. This also signifies a marked change in the mind set of the people, from expectations of charity or doles to self reliance with dignity.
- Linkage with banks and access to funds allows people to earn back their lost assets such as livestock and jewellery and strengthen agriculture. More importantly, they only need to pay 8-11% rate of interest per annum (as against 36% to 60% charged by money lenders). In other words, people are

-

<sup>&</sup>lt;sup>17</sup> AGRAR-Augmentation of Groundwater Resource through Artificial Recharge-an international collaborative research project of which VIKSAT is a partner. The project is supported by DFID-UK and coordinated by British Geological Survey, UK. For detailed report visit (www.iah.org/recharge/projets/html/)

<sup>&</sup>lt;sup>18</sup> State Bank of India

now better equipped to face any future drought thanks to the access to bank loans which was absent during the 1999-2002 spell.

- Analysis of bank loan utilisation indicated that almost 70% of the loan was for agriculture and animal husbandry, while 10% was for releasing land mortgaged during the drought period. This interesting paradigm shift is clear evidence that women's participation in family livelihoods has gone up, adding a newer dimension to livelihood management. It has also initiated a direction towards women empowerment evident from their decision making role at family and village levels. Historically, men used to take 7-12 years to release the mortgaged land or repay loans taken from money lenders. Women could hasten livelihoods restoration because of their intrinsic risk taking ability and vision (Mudrakartha S, 2005, Mudrakartha S, 2006).
- In addition to banks, many families have taken loans from the revolving fund of the local NGO (VIKSAT) for purposes such as releasing jewellery pawned, setting up small business, purchasing food grains and fodder. This fund, operated by a committee comprising representatives of the people's institutions, local leaders and the NGO as per certain norms, catered to those needs that are either not covered by the bank, interest rate high or entailed cumbersome procedure. Almost 62% of the fund was used for purchase of seeds and agricultural inputs, while 17% was used for purchase of livestock as it could easily feed into the existing dairy business (Mudrakartha S, 2006). Farm based microenterprises such as amla products, processed condiments, spices and chillies, as well as non farm based enterprise such as handicrafts, bakery, kirana shops, flour mill, washing powder preparation and cloth products are slowly picking up. Transactions to the tune of USD 85,000 are made till date which indicates vision, commitment and financial management skills of the women's groups and the federations.

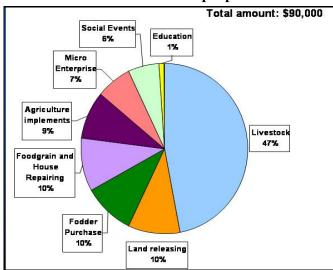


Figure 6: Loan from State Bank of India and purposes.

Source: Mudrakartha S, 2006

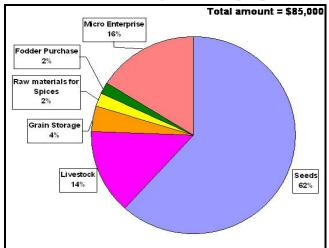


Figure 7: Loan from VIKSAT Revolving Fund and purposes.

Source: Mudrakartha S, 2006

- Concepts of seed village and fodder security have been introduced as part of which select farmers from within a village were given good quality improved seeds for multiplication. Beginning with one village in 2003, this year (2005-06) almost 200 farmers across eight villages are raising seeds which would meet the requirements of approximately 10-12 villages. Similar procedure is being adopted for fodder, but generally as part of the integrated agriculture approach.
- In the context of institutions, the community based institutions are more or less in place. Post drought, specific efforts were made to link up with concerned government departments of agriculture, research, extension, seeds, horticulture, livestock and water resources in order to benefit from their technical knowledge as well as draw projects and schemes, including demonstration experiments.
- The federations are taking up a bigger role in terms of sourcing agricultural inputs and fodder in bulk and trading, in the process, providing a decent saving for the farmer as well as improving the federation's financial position. Women's groups and Women's federations are making progress in terms of rendering loans accessible to more number of members who are investing in agriculture as well as in livestock purchase. The milk production is linked with the local diary increasing cash availability.
- Migration resource centres are planned to help migrating families make informed choices so that vulnerability is reduced. In addition to making use of the IT, these centres will be operated by educated members from the villagers themselves. However, the NGO will help manage and train on the technical part. As part of the activities, information on the menu of adaptive strategies in vogue will be disseminated. This strategy is relevant due to the fact that the understanding of and response to drought events is not uniform among villages and within villages.

# **Implications for Policy**

First, there is a need to recognise the fundamental link between ground water and drought, in particular, in the semi arid and arid zones (Mudrakartha S and MP Madhusoodhan 2005). Two aspects are important here: one, the role of the community in planning, implementation and monitoring. This should include space for community management of groundwater; two, the need for integrating drought interventions into the District Perspective Plan<sup>19</sup> so that ad hoc spending of large funds during drought events is avoided.

Annual recharge is a crucial element in the context of community management of groundwater and forms the lifeline of the productive systems in drought prone areas. Therefore, rainwater harvesting for enhancing recharge artificially on a scientific basis should from an integral part of the district perspective plan taking into consideration the site specific hydrogeology to make the recharge activity effective and meaningful (Mudrakartha S and MP Madhusoodhan 2005). Site specific research is essential to evolve an array of artificial recharge standards to suit different hydrogeological settings (Mudrakartha S et al 2004c).

Second, appropriate policy change to promote community management of ground water is an immediate priority. Indian experience with forestry management, canal irrigation, watersheds, etc. shows that without people's participation resource protection, development and management is not possible. It is logical that the same principle be extended to the management of ground water. This is relevant even in the face of the rapidly changing externalities as a majority population still depends upon natural resource based primary productive systems.

Third, relates to the need for convergence of institutions. Many institutions are promoted as part of various rural development programmes, often in the same village or in a cluster of villages. While multiplicity of institutions is not an issue, convergence and mutuality constitute the need of the hour. Therefore, an institutional arrangement that coordinates the functions of the various institutions within the perspective plans of an area or an agro-climatic zone needs to be evolved.

Fourth, management of resource through community (forestry or ground water, for example), always throws up a variety of management issues. Lack of legal authority, in particular, related with resources, severely hampers their effective functioning. This would also throw up conflicts and litigations leading to adverse impact on the resource management. Appropriate policy changes are therefore needed to empower the people's institutions. A related concern is the convergence with the gram sabha in some way.

Fifth, the changed resource paradigm demands co-management of conventional and people's adaptive strategies. Conventional strategies provide a broader canvas, including linkages with micro-level implementation while adaptive strategies help in rooting the conventional strategies in the community domain.

Sabarkantha district including artificial recharge activities as one of the major components.

<sup>&</sup>lt;sup>19</sup> Under the National Food For Work Programme (now renamed as National Rural Employment Guarantee Scheme), the Government of India has identified 150 backward districts for preparation of District Perspective Plans, which is underway. VIKSAT has prepared such a perspective plan for

Sixth, livelihood diversification both within and beyond the primary productive sectors needs a stronger push. Although this is happening, the efforts are mostly straight jacketed, that is, highly sectoral. While the financial institutions push for formation of SHGs and microenterprises, the backward and forward linkages are often neglected and as a result weak. While a focussed, target oriented approach may help in achieving scale, a broader policy canvas should be spelt out to convey the larger picture.

Seventh, women have proved their skills in strengthening livelihoods as also diversification in order to reduce vulnerability. Ensuring backward and forward linkages with women's enterprises for better results will help build stronger and more resilient adaptive mechanisms. Necessary capacity building strategy should become an integral component of the programme implementation.

Eighth, access to credit is important to help communities come out of the indebtedness trap. A proper combination of community based institution(s), local formal (institutions such as dairy) and a committed NGO with active financial agency (such as SBI or NABARD) could result in strengthening people's capacities to evolve more effective adaptive strategies.

Communities are increasingly making use of the communications technology such as the telephones/ mobiles through social networks for making informed choices of work during migration. However, since this trend has set in only of late and as it depends upon a variety of complex factors, it may be too premature to expect people to be in complete command and control of their adaptive strategies of in the choice of work. The key message is that the people are developing confidence both at the family level and the community/ village level to face droughts. Their attempt is to develop the ability to maintain the primary livelihood systems namely agriculture and animal husbandry, mostly in combination. They would like to complement these efforts with non-land based options to build in the required capacity to adapt to increasing resource challenges. They are also increasingly becoming conscious of the need for an institutional approach to take full advantage of the social capital they have, and built up over a period of time. This strategy allows them to choose occupations they prefer, and not any occupation under compulsion, as it used to be.

In order that community's efforts are effective, suitable policies to check resource (ground water, surface water, land etc.) depletion, degradation and diversion should be formulated carefully. Policies should not be wishful statements but should be those which value processes and are community-centric. They should aim at bridging disconnects-a major lacuna-not only in many of the policy statements but also in implementation. The fact that in India, livelihoods and natural resources are intricately connected for a vast majority of the population should be borne in mind. Realignment of livelihoods and trimming down the huge (and unwieldy) number of agriculture-dependent families up to a certain level may happen naturally because of the availability of an increased range of non land income generating options, thanks to the IT, infrastructure and communication projects. But for the adaptive strategies, this is a welcome trend as a wider basket of options reduces vulnerability and increases stability.

#### Conclusion

Groundwater decline and the associated quality problems in India during the past couple of decades have resulted in severe challenges to the primary productive systems, namely, agriculture and dairy. Sixty per cent of India's geographic area is under semi arid and arid conditions where the agriculture and dairy based livelihoods often get jeopardized due to long spells of drought conditions.

Based on a study on 400 households in three locations in arid and semi arid regions of Gujarat, this study found that people's response to such drought conditions is not uniform. It varies from a reasonably well thought out strategy to *ad hoc* measures, from household based to community based. This variation is found to be dependent upon factors such as social and kinship networks, awareness and education levels, ability to diversify within the primary productive systems and beyond, and non land based income options. This is, in addition to the economic status of the family and the cohesiveness of the particular caste.

However, it is also found that in spite of the social, economic, caste and gender differences, the presence of a strong and robust institutional mechanism (such as the Dairy, Village and *taluka* level cooperative societies and a committed NGO) goes a long way in providing a complementary, enabling support to families in their adaptive efforts. In particular, during drought conditions, people often made desperate efforts to corner whatever ground water was available to sustain their kharif (monsoon) crops and the rabi crops. But long dry spells tended to erode even local seeds and biomass placing the affected in the hands of the market forces.

Although perceptional differences exist among communities from the three areas as to the causes of drought, a majority believed in the lack of adequate and timely water availability, including from ground water sources, as a key reason for the livelihood woes. As part of their adaptive strategy, people resorted to borrowing money, selling away *jewellery*, migration and dairy business. Extreme cases of selling away top soil for brick making were also identified; farmers who did this were fully aware of the long term implications on future crop yields. However, they perceived this as a better option than selling away the land which is linked with the family's social status.

What then is the way out? The study indicates the need for viewing through a livelihoods lens, and not through pure economics lens. The study underlines the dire need for enabling policies and, more importantly, their effective implementation to complement and supplement people's own efforts and adaptive strategies at local level. The study also highlights some policies and programmes which have made positive contribution, intended or unintended, to the adaptive strategies of the people. Examples include tribal job reservation policy, free education for girls and the joint forest management programme. Significantly, the regenerated forest cover in Bhiloda has also helped maintain environmental flows that delayed the effects of drought compared to Satlsana and Bhuj areas where such programme was absent, primarily due to non availablity of forest land.

Finally, the study emphasizes that adaptive strategies of the people do need to be embedded in the larger conventional resource management systems and welfare measures.

\*\*\*\*

**Appendix 1**The following table describes in brief the key characteristics of the study areas:

Sr. no.	Satlasana	Bhiloda	Bhuj	
Literacy (State)				
69.97%;				
Male: 80.5%;				
Female: 58.6%)				
<ul> <li>Taluka</li> </ul>	61%	70%	50%	
• Male	69%	57%	56%	
Female	31%	43%	43%	
Caste	Thakore, Chauhan	Scheduled	Rabari, Bharvad,	
composition	(Backward	Tribes, Muslims	Darbar and others	
	communities)			
	and Patels			
Livelihood				
options	A 1 1,	Forest products,	Animal husbandry,	
<ul> <li>Primary</li> </ul>	Agriculture	Agriculture,	handicrafts	
	Animal husbandry	Animal	Agriculture	
	C	husbandry Govt. Service		
• Others	Service (mostly	Govi. Service		
	private) and small business			
Climatic	Semi-arid zone;	Semi-arid zone;	Drought prone arid	
conditions	650mm	750mm	zone, disaster	
Rainfall	0.50111111	73011111	(earthquake, cyclone)	
			prone	
			350 mm, erratic	
Resource	Moderate soil	Moderate soil	Poor to moderate	
Condition (water	fertility; high	fertility;	groundwater	
and soil/land)	groundwater	groundwater	occurrence, high TDS	
	depletion and	quality medium;	in ground water;	
	quality		saline soils	
	deterioration			
Marginal farmers	63%	71%		
Landless	14%	3%	57%	
Women	Practice purdah	Practice purdah	Practice purdah (veil)	
0.1	(veil) system	(veil) system	system	
Others	Improved local	Local breed of	Local breed of	
	breed of livestock;	livestock; traditional	livestock; traditiona	
	changing agricultural	agriculture	agriculture practices	
	practices			
	practices	practices		

#### **References:**

- COMMAN 2005. Community Management of Groundwater Resources in Rural India: Background papers on the causes, symptoms and mitigation of groundwater overdraft in India. British Geological Survey Commissioned Report. CR/05/36N. Research Report.
- COMMAN 2005. Managing Groundwater Resources in Rural India: the Community and Beyond. British Geological Survey Commissioned Report. CR/05/36N, Synthesis Document.
- Government of India, Minor Irrigation Census, 1996.
- Janakarajan S 1993. In Search of Tanks: Some Hidden Facts. Economic and Political Weekly. June.
- Janakarajan S 2003. Need to Modernize the Tradition: Changing Role of Tanks in Response to Scarcity and Variability. Conference on Market Development of Water & Waste Technologies through Environmental Economics. New Delhi
- Moench M 2006. When Wells Dry But Livelihoods Continue, Chapter 9 of this book
- Moench M and Ajaya Dixit, 2004 (Eds). Adaptive Capacity and Livelihood Resilience: Adaptive Strategies for Responding to Floods and Droughts in South Asia. ISET-USA and Nepal.
- Mudrakartha S, M.P. Madhusoodhanan and J Srinath 2004. Community Management of Groundwater Resources in Rural India: A Study of Bhanavas, Samrapur and Nana Kothasana Villages of Satlasana *Taluka*, Mahesana District, Gujarat, India. Ahmedabad.
- Mudrakartha S, 2004a, Problems, Prospects & Attitudes in Ensuring Water Security in Arid and Semi Arid Zones. Proceedings of the Regional Workshop on Management of Aquifer Recharge and Water harvesting in Arid and Semi-arid Regions of Asia, Yazd, Iran, 27th Nov.-1st Dec.
- Mudrakartha, S. and S.K. Gupta. 2004b. Ensuring Rural Drinking Water Supply in Gujarat: Resources. Task Force Paper on Water Resources for Government of Gujarat.
- Mudrakartha S, M.P. Madhusoodhanan and J Srinath 2004c. "Coping and Adaptive Response to Drought in Gujarat. VIKSAT. Also Adaptive Strategy and Livelihood Resilience: Adaptive Strategies for Responding to Floods and Droughts in South Asia. (Marcus Moench & Ajaya Dixit-Eds, 2004.). ISET, USA.
- Mudrakartha S and M.P. Madhusoodhanan 2005. Declining Water Levels and Deteriorating Livelihoods. Background Research papers to Community Management of Groundwater in Rural India: Research Report *in* British Geological Survey Commissioned Report CR/05/36N. DFID, UK.
- Mudrakartha S, J. Srinath and Sanjay Pawar 2005. Augmenting Groundwater Resources through Artificial Recharge: A Case Study of Aravalli Hills, Satlasana, Gujarat.
- Mudrakartha S 2006. Women in Livelihoods: SHG as a medium of Empowerment. International Conference on Adaptation to Climatic Change and Variability: Emerging Issues in India and the US. Jan. 5-7.
- Mukherji A. and Tushaar Shah. 2003. Groundwater Governance in South Asia: Governing a Colossal Anarchy, No 13. Vallabh Vidyanagar: IWMI-Tata Water Policy Programme.
- Ramachandran R 2000. Frontline, Volume 17 Issue 12, June 10 23, 2000.

- Tenth Five Year Plan: 2002-07, Disaster Management: The Development Perspective. Government of India (www.planningcommission.nic.in).
- Vaidyanathan, A. 1999. Water Resource Management. Delhi: Oxford University Press.
- VIKSAT Annual Reports 1998-2005.

\*\*\*